



# Lockerbie, Dumfries and Galloway

Population 4,287

Lockerbie is in Dumfries and Galloway. In the 18th century the area was a sheep farming area and Lockerbie was the local market town. It is still a local market town with agro-food industries including a creamery.

This type of medium-sized town is extremely mixed in terms of demographics. There is a particularly wide range of people, housing and activities. The number of older couples with no children are higher than average. There is a mix of professional and non-professional jobs, and part-time and self-employment are both important for a significant proportion of residents. Socioeconomic status is higher than in other kinds of town and there is a mix of professionals and nonprofessionals, those with higher and lower educational attainment.

Lockerbie is an independent town.

Its most similar towns are Turriff, Castle Douglas, Kirkwall, and Kelso.

To gain more insight into Lockerbie, compare it to any of the other towns included in USP.

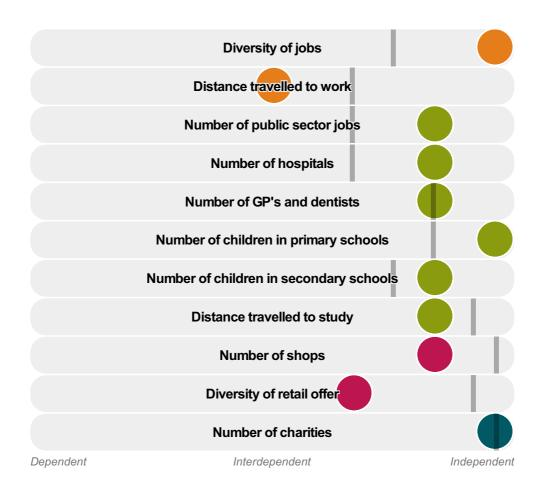
### **Inter-relationships**

Dependent

Interdependent

Independent





#### Lockerbie is an independent town.

Combining inter-relationships and typology, Lockerbie is grouped with 11 other towns. It has similarities to these towns in terms of the number of charities, children in secondary schools, jobs, public sector jobs, shops, and GP's and dentists. It also has similarities in the distance travelled to study.

- Employment
- Public
- Commercial
- Social
- Average for the category

### **Change**

#### Population change 2001 to 2011

12%

More than similar towns per head of population

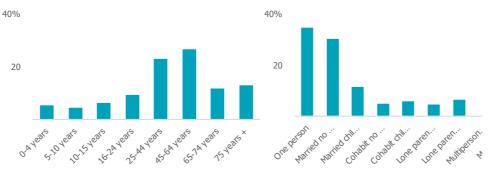
### **Population**

**Population 2011** 

4k

Less than similar towns

Age Household composition



### **Employment**

**Jobs** 

2k

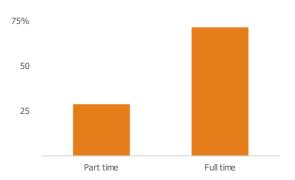
Less than similar towns per head of population

Jobs change 2009 to 2014

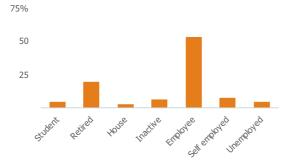
0%

More than similar towns per head of population

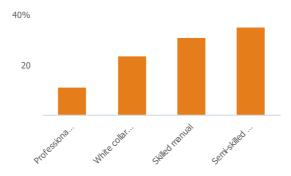
### Employment type(%working full time vs part time aged 16-74)



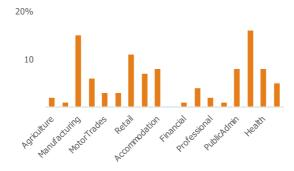
Occupation (% aged 16-74)



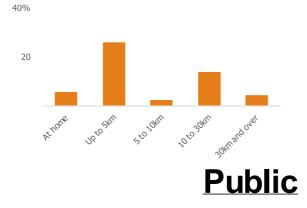
Social Grade (% households aged 16-64)



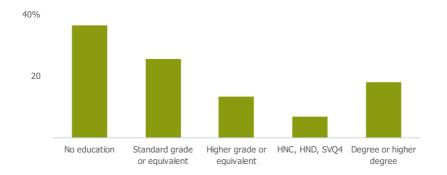
**Sector Diversity** 



**Distance travelled to work** 



Education (% all people aged 16 and over)



#### **Children in primary schools**

673

More than similar towns per head of population

### **Commuter Flow Map**

Coloured and grey lines/pins show the main and smaller commuter flows, respectively, between this town and the other towns in Scotland.

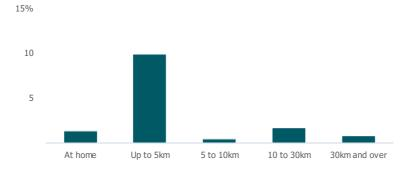
#### **Commercial**

Number of people per shop

65

#### **Social**

#### **Distance travelled to study**



#### Number of residents per charity

79

More than similar towns per head of population

## Connectivity and environment assets

#### Average download speed (MBs)

24

More than similar towns per head of population

#### **Download**

Download all of the Lockerbie data in PDF format.

Download PDF (https://usppreview.blob.core.windows.net/pdfs/Lockerbie.pdf)







